DECEMBER 21, 2020 CC MINUTES

A regular meeting of the City Council of the City of Fort Calhoun, Nebraska, was held in open and public session at 7:00, on Monday, December 21, 2020 at the Fort Calhoun Council Chambers, in Fort Calhoun, Nebraska.

Notice of the meeting was given in advance thereof by publication, said form of notice being a designated method for giving notice, an affidavit of publication being attached to these minutes.

Advance notice of this meeting was also given to the Mayor and all Council Members. Availability of the agenda was communicated in the advance notice and in the notice to the Mayor and Council Members.

In accordance with Section 84-1412 sub section eight (8) of the Reissue Revised State Statutes of the State of Nebraska 1943, as amended, one copy of all reproducible written material to be discussed is available to the public at this meeting for examination and copying.

Mayor Robinson stated persons wishing to address the Governing Body on an agenda item shall wait to be identified by the Presiding Officer; then, after stating their name and address for the record, may proceed to speak. No person, other than the Council and the person having the floor will be permitted to enter any discussion without the permission of the Presiding Officer. Remarks shall be limited to five minutes unless extended or limited and repetitive or cumulative remarks may be limited or excluded by the Presiding Officer.

Please note that the meeting minutes are not approved until the next regular City Council meeting.

On roll call, the following Council Members answered present: Nick Schuler, Lori Lammers, Ritch Nelson, and Bob Prieksat.

Mayor Robinson publicly stated to all in attendance that a current copy of the Nebraska Open Meetings Act was available for review and indicated the location of such copy in the room where the meeting was being held.

Mayor Robinson led those present in the Pledge of Allegiance.

With a quorum present, Mayor Robinson presided, and the clerk recorded the proceedings.

Member Prieksat made a motion seconded by member Nelson to approve the following consent agenda: *November 16, 2020 City Council minutes, Treasures Report for November 2020, December 7, 2020 Planning Commission minutes, December 1, 2020 Christmas in Calhoun minutes, Maintenance Report, November 2020 Washington County Sheriff's Statistics;* with members Prieksat, Schuler, Lammers, and Nelson voting "Aye", motion carried.

Member Prieksat made a motion seconded by member Lammers to approve the following bills: ABE'S TRASH SERVICE, INC - 179.82, ACCESS SYSTEMS LEASING - 187.44, AMERICAN BROADBAND -563.44, BLAIR ACE HARDWARE - 57.62, BOK FINANCIAL - 5400.00, BOMGAARS - 335.40, BRIAN'S TREE SERVICE - 600.00, CAPPEL AUTO SUPPLY, INC - 41.36, CHASE BANK - 2,687.50, CITY OF BLAIR - 5,560.37, COLONIAL RESEARCH - 599.75, CORE & MAIN - 1083.04, CORNHUSKER PRESS - 79.20, ELECTRIC PUMP, INC. - 4,195.00, ENTERPRISE MEDIA GROUP - 198.78, IIMC - 175.00, J. P. COOKE CO. - 51.75, JEO CONSULTING GROUP, INC. - 6478.75, JM ONLINE - 289.95, JUDY BOYD - 121.08, KAMB & C ENTERPRISES - 65.00, KENT AND GABE AUCTIONEERS INC - 550.00, LOGOS PLUS - 874.00, LORRINE LAMMERS - 205.00, M.U.D. - 248.99, NE MUNICIPAL POWER POOL - 5,265.00, NE PUBLIC HEALTH ENV LAB - 15.00, NEBRAKSA DEQ - 15,239.66, NEBRASKA SALES TAX - 3,107.55, O.P.P.D. - 2,569.00, ONE CALL CONCEPTS, INC - 18.45 PAM FILMER - 357.38, PAPIO-MISSOURI RIVER N. R. D. - 6282.54, QUILL CORPORATION - 63.98, S E SMITH & SONS - 13.16, TALBOT LAW OFFICE - 542.50, VERIZON WIRELESS - 123.18, VISA - 2,119.78, WASHINGTON COUNTY SHERIFF - 29,410.82, WASHINGTON COUNTY TREASURER - 113.08, Total – 96069.32; with members Nelson, Prieksat, Schuler, and Lammers voting "Aye", motion carried.

The public hearing relating to AN AMENDMENT OF THE FORT CALHOUN ZONING ORDINANCE TO ARTICLE 5 SECTION 5.06 - LAND USE CATEGORIES MATRIX opened at 7:05 p.m. There were no written. Lucas Billesbach, City Engineer, discussed the regulations. Commercial kennels are a conditional use in the TA-1 district, but in the matrix they are listed as permitted. The amendment is to make commercial kennels a conditional use in the matrix, as well as other uses that were listed as permitted in the TA-1/RR districts in the matrix. The public hearing closed at 7:07 p.m.

Lucas Billesbach, City Engineer, gave an update on the Adams Street Corridor Phase 2&3 Park Improvement Project.

Member Prieksat made a motion seconded by member Lammers to approve Pay Application No. 1 for the 2020 Adams Street Corridor Park Improvements – Group B in the amount of \$228,634.50 to Dostals Construction, Inc. With members Lammers, Nelson, Prieksat, and Schuler voting "Aye", motion carried.

Member Prieksat made a motion seconded by member Schuler to award a contract to Midwest Excavating, LLC in the amount of \$26,451.07 for the 2020 14th Street Headwall Improvements and authorize the mayor to execute the same. With members Schuler, Lammers, Nelson, and Prieksat voting "Aye", motion carried.

Member Schuler introduced **Ordinance 772** entitled:

AN ORDINANCE OF THE CITY OF FORT CALHOUN, NEBRASKA, TO AMEND SECTION 5.06 LAND USE MATRIX, OF THE FORT CALHOUN ZONING ORDINANCE; TO REPEAL ANY AND ALL ORDINANCES IN CONFLICT HEREWITH; AND TO PROVIDE AN EFFECTIVE DATE

Member Schuler moved that the statutory rule requiring an ordinance to be fully and distinctly read on three different days be suspended. Member Nelson seconded the motion. With members Prieksat, Schuler, Lammers, and Nelson voting "Aye", motion carried.

Member Schuler made a motion for final approval of Ordinance 772, and member Nelson seconded. With members Nelson, Prieksat, Schuler, and Lammers voting "Aye", motion carried.

Member Prieksat introduced **Resolution 2020-9 – Year-End Certification of City Street Superintendent** and moved for its passage and adoption. Member Schuler seconded the motion. On roll call the following voted "Aye": Lammers, Nelson, Prieksat, and Schuler. The passage and adoption of said Resolution having been concurred by most of all members of the Council, the Mayor declared the Resolution adopted and, in the presence of the Council, signed and approved the Resolution and the Clerk attested the passage and approval of the same and affixed her signature thereto.

A true and complete copy of the said Resolution is as follows:

RESOLUTION NO. 2020-9

Whereas: State of Nebraska Statutes, sections 39-2302, and 39-2511 through 39-2515 details the requirements that must be met in order for a municipality to qualify for an annual Incentive Payment; and

Whereas: The State of Nebraska Department of Transportation (NDOT) requires that each incorporated municipality must annually certify (by December 31st of each year) the appointment of the City Street Superintendent to the NDOT using the Year-End Certification of City Street Superintendent; and

Whereas: The NDOT requires that such certification shall also include a copy of the documentation of the city street superintendents appointment, i.e., meeting minutes, showing the appointment of the City Street Superintendent by their name as it appears on their License (if applicable), their License Number and Class of License (if applicable), and type of appointment, i.e., employed, contract (consultant, or interlocal agreement with another incorporated municipality and/or county), and the beginning date of the appointment; and

Whereas: The NDOT also requires that such Year-End Certification of City Street Superintendent form shall be signed by the Mayor or Village Board Chairperson and shall include a copy of a resolution of the governing body authorizing the signing of the Year-End Certification of City Street Superintendent form by the Mayor or Village Board Chairperson.

Be it resolved that the Mayor of Fort Calhoun is hereby authorized to sign the attached Year-End Certification of City Street Superintendent form.

Adopted this 21st day of December 2020 at Fort Calhoun, Nebraska.

Attest: Alicia Koziol, City Clerk

The meeting was adjourned Sine Die at 7:14 p.m.

Mayor Robinson administered the Oath of Office to Council Member Andy Bowser and Council Member John Kelly.

Mayor Robinson reconvened the City Council meeting at 7:21 p.m. On roll call, the following Council Members answered present: Nick Schuler, John Kelly, Andy Bowser, and Bob Prieksat.

Member Schuler made a motion, second by Kelly to elect Bob Prieksat as City Council President. With members Prieksat, Schuler, Kelly, and Bowser voting "Aye", motion carried.

Mayor Robinson made the following 2021 appointments: City Clerk-Alicia Koziol; Treasurer-Katie Knight; City Attorney-Edmond E. Talbot III; Park Commissioner-Bob Prieksat; Sewer Commissioner-Nick Schuler; Street Commissioner-Andy Bowser; Water Commissioner-John Kelly; City Engineer, Lucas Billesbach, PE, JEO Consulting Group, Inc.; Street Superintendent: Steven Parr, Principal, JEO Consulting Group, Inc.; Planning Commission: Tony Knight, Brian Lasher (2021-2023); Enhancement Committee: Rosie Therkildsen, Judy Boyd, (2021-2023)

Future council dates:

- *January City Council meeting will be held on January 20, 2021.
- *February City Council meeting will be held on February 16, 2021
- *Council Workshop Saturday, January 16, 2021 at 9:00 a.m. Noon

Following a motion and vote, Mayor Robinson declared the meeting adjourned at 7:26 p.m.

Mitch Robinson, Mayor

ATTEST: Alicia Koziol, City Clerk

City of Fort Calhoun Fund Report

Page 1 of 1

For the period ending: 12/31/2020

Description		Beginning Balance	Revenues	Expenses	Ending Balance
		-			
General		170,918.43	95,290.55	25,381.27	240,827.71
Local Sales Tax		340,615.71	120,913.02	84,624.61	376,904.12
Street		155,581.48	19,487.30	26,249.50	148,819.28
Police		-132,111.59	50.00	29,410.82	-161,472.41
Fire		0.00	0.00	0.00	0.00
Building		34,000.00	0.00	0.00	34,000.00
Parks		-168,583.54	1,100.00	234,980.68	-402,464.22
Water		45,760.10	25,680.04	33,798.06	37,642.08
Sewer		73,412.32	33,783.55	21,512.40	85,683.47
Sewer Sinking		3,603.61	0.00	0.00	3,603.61
Lottery		175,801.90	398.52	0.00	176,200.42
Bond Retirement		174,001.15	994.29	8,087,50	166,907.94
Enhancement		7,554.17	0.00	121.08	7,433.09
Christmas in Calhoun		4,980.75	0.00	991.14	3,989.61
	Total All Funds	885,534.49	297,697.27	465,157.06	718,074.70

Date Range
Starting: 12/1/2020
Ending: 12/31/2020

January 4, 2021 Planning Commission Minutes

Vice Chairman Eric Herbert called the regular meeting of the Fort Calhoun Planning Commission to order at 7:01 P.M. Monday, January 4, 2021. Notice of the meeting was given in advance thereof by publication or posting said forms of notice being designated methods for giving notice, an affidavit of publication or a certification of posting being attached to these minutes.

The agenda packets were distributed to the Chair and Board Members on Thursday, December 31, 2020. Meetings are open to the public. Vice Chairman Herbert announced a copy of the open meetings law, which is posted continually for public inspection on the wall in the Council Chambers/Library.

The following answered roll call: Nate Dougherty, Eric Herbert, and Tony Knight were present. Member Donald Welchert was absent.

Member Dougherty made a motion to approve the December 7, 2020 minutes. Member Knight seconded the motion. With members Knight, Dougherty, and Herbert voting "Aye", motion carried.

Public Hearing:

The public hearing to CONSIDER THE PRELIMINARY AND FINAL PLAT APPLICATIONS FOR THE SUBDIVISION OF WELCHERT ACRES LOTS 1 THRU 4, BEING A PLATTING OF TAX LOT 99, LYING IN THE SE ¼ SW ¼ OF SECTION 2, T17N, R12E OF THE 6TH P.M., WASHINGTON COUNTY, NEBRASKA opened at 7:03 p.m. The developer questioned the setbacks for Rural Residential. City Engineer, Lucas Billesbach, explained that the developer can petition the setback and request an amendment to the zoning ordinance. The City Engineer also discussed the requirement for a permit for septic from NDEE for lots that are under three acres. The public hearing closed at 7:10 p.m.

New Business:

Member Dougherty made a motion to recommend approval for the Preliminary and Final Plat Applications for the Subdivision of Welchert Acres Lots 1 thru 4, being a platting of Tax Lot 99, in Washington County, Nebraska, with the condition that the NDEE permit is submitted to the City before the plat is signed. Member Knight seconded the motion. With members Knight, Dougherty, and Herbert voting "Aye", motion carried.

Member Appointments and Election of Officers:

Vice Chairman Herbert acknowledged the appointment of Brian Lasher to the Planning Commission.

Member Knight nominated Eric Herbert for Chairman, seconded by member Dougherty. With members Dougherty, Herbert, Knight, and Lasher voting "Aye", motion carried.

Member Knight nominated Nate Dougherty for Vice Chairman, seconded by member Herbert. With members Lasher, Dougherty, Herbert, and Knight voting "Aye", motion carried.

Member Herbert nominated the City Clerk (Alicia Koziol) to continue as secretary, seconded by member Knight. With members Knight, Lasher, Dougherty, and Herbert voting "Aye", motion carried.

<u>Permits</u>: Chairman Herbert noted the permits issued in December were reviewed.

Total Issued Permits = 6

Building - Other = 2; Building - New S/F Res. = 0; Electrical = 1; Mechanical = 2; Plumbing = 0; Other = 1

With no further business coming before the commission, the meeting adjourned at 7:14 P.M.

Attest: Alicia Koziol City Clerk

Maintenance Tasks Completed Report December 16th, 2020 – January 13th, 2021

PUBLIC WORKS

- NRD 1&2 read/logged daily
- w/w station daily inspection & log
- Locates
- Monthly & quarterly water samples taken
- Water meter's read & data logs
- Water meters/readouts repaired as needed/new installed
- Emergency locates
- Respond to w/w alarms
- Water System drawings and measurements (in progress)
- Started exercising valves
- Water service located and turn off after hours

STREETS

- Tree dump pushed & burned
- Sign/post repair
- Cleaned storm sewer
- Installed snowplows, sanders, and brine equipment
- Pretreated roads (12/22, 12/28)
- Snow removal and sand (12/23 & 12/24, 12/29 & 12/30, 1/7)
- Christmas lights removed
- Made brine

EQUIPMENT MAINTENANCE

- Vehicles washed as needed
- Maintenance shop cleaned weekly

PARKS

- Daily park checks and clean-up
- Branches removed (as needed)
- Trash removed
- · Christmas lights removed

MEETINGS

- Council meeting(s)
- Locate meets several
- Splash pad meeting & inspections
- Mulhall's about brine additive
- Mayor @ Pioneer Drive (ice)
- Knight house @ storm sewer

OTHER

- Campground waterline started
- Moved grinch daily and delivered donations to church
- Prep for CC workshop

WASHINGTON COUNTY SHERIFF'S OFFICE

CONTRACT STATS:

City of: Ft Calhoun	Month: December	Year: 2020
Average hours per Day:	7 hrs 3 n	ninutes
Hours per week:	Dec 1 to Dec 7	45 hrs 35 minutes
	Dec 8 to Dec 14	46 hrs 25 minutes
	Dec 15 to Dec 21	45 hrs 20 minutes
	Dec 22 to Dec 28	50 hrs 45 minutes
	Dec 29 to Dec 31	23 hrs 25 minutes
Average Weekly Hours:	49 hrs 21	minutes
Total Monthly Hours:	211 hrs 30	minutes

_	Monthy Activities
Warnings Issued:	12
Citations Issued:	4
Parking Complaints:	0
Arrests:	0
Accidents:	0
Business Checks:	289
Reports:	2
_	

Previous Month
22
1
0
0
0
310
3

				Arrival	Departure	Total	Parking				
Officer	City	Date	Day	Time	Time	Time	Warning	Accident	Report	Arrest	Comments
Carey	FC	12/01/20	Tues	2:25	2:50	25	0	0	0	0	Patrol
Dein	FC	12/01/20	Tues	7:40	8:40	60	0	0	0	0	Patrol
Dein	FC	12/01/20	Tues	12:30	13:00	30	0	0	0	0	Patrol
Willis	FC	12/01/20	Tues	7:15	7:35	20	0	0	0	0	Patrol
Kruse	FC	12/01/20	Tues	9:00	10:00	60	0	0	0	0	Patrol
Kruse	FC	12/01/20	Tues	10:45	11:15	30	0	0	0	0	Patrol
Judkins	FC	12/01/20	Tues	19:40	20:20	40	0	0	0	0	Patrol
Anderson	FC	12/01/20	Tues	21:15	22:15	60	0	0	0	0	Patrol
Byelick	FC	12/01/20	Tues	7:45	7:55	10	0	0	0	0	Patrol
Byelick	FC	12/01/20	Tues	7:45	7:55	10	0	0	0	0	Patrol
Anderson	FC	12/02/20	Wed	0:15	1:30	75	0	0	0	0	Patrol / Business Checks
Peters	FC	12/02/20	Wed	11:15	12:45	90	0	0	0	0	Patrol
Peters	FC	12/02/20	Wed	14:45	15:45	60	0	0	0	0	Patrol / School Patrol
Spilinek	FC	12/02/20	Wed	2:00	3:30	90	0	0	0	0	Patrol
Vacha	FC	12/03/20	Thurs	20:00	22:00	120	0	0	0	0	Patrol
Vacha	FC	12/03/20	Thurs	22:30	22:40	10	0	0	0	0	Patrol
Vacha	FC	12/03/20	Thurs	1:40	2:20	40	0	0	0	0	Patrol / Business Checks
Willis	FC	12/03/20	Thurs	7:10	7:30	20	0	0	0	0	Patrol
Bebensee	FC	12/03/20	Thurs	7:45	8:45	60	0	0	0	0	Patrol / School Patrol
Bebensee	FC	12/03/20	Thurs	11:10	11:40	30	0	0	0	0	Patrol
Bebensee	FC	12/03/20	Thurs	14:40	15:30	50	0	0	0	0	Patrol / School Patrol
Shawn	FC	12/03/20	Thurs	20:00	21:30	90	0	0	1	0	Follow up car/deer accident
Shawn	FC	12/03/20	Thurs	22:30	23:00	30	0	0	0	0	Patrol
Shawn	FC	12/04/20	Fri	0:50	1:20	30	0	0	0	0	Patrol / Business Checks
Byelick	FC	12/04/20	Fri	8:00	8:15	15	0	0	0	0	Patrol
Kelley	FC	12/04/20	Fri	7:25	9:10	105	0	0	0	0	Patrol / School Patrol
Kelley	FC	12/04/20	Fri	16:00	16:20	20	0	0	0	0 '	elfare Check-parent wouldn't coor <mark>յ</mark>
Kruse	FC	12/04/20	Fri	9:30	10:30	60	0	0	0	0	Patrol
Judkins	FC	12/04/20	Fri	22:40	23:10	30	0	0	0	0	Patrol
Anderson	FC	12/04/20	Fri	22:05	23:45	100	0	0	0	0	Patrol
Anderson	FC	12/05/20	Sat	0:00	0:20	20	0	0	0	0	CFS
Anderson	FC	12/05/20	Sat	2:30	3:40	70	0	0	0	0	Patrol / Business Checks
Dein	FC	12/05/20	Sat	8:00	9:00	60	0	0	0	0	Patrol
Dein	FC	12/05/20	Sat	11:35	12:35	60	0	0	0	0	Patrol
Dein	FC	12/05/20	Sat	15:05	16:05	60	0	0	0	0	Patrol
Judkins	FC	12/05/20	Sat	19:20	19:35	15	0	0	0	0	Patrol

Judkins	FC	12/05/20	Sat	22:40	23:10	30	0	0	0	0	Patrol
Anderson	FC	12/05/20	Sat	20:30	21:30	60	0	0	0	0	Patrol
Anderson	FC	12/05/20	Sat	23:40	0:15	35	0	0	0	0	Patrol
Anderson	FC	12/06/20	Sun	0:40	1:40	60	0	0	0	0	Patrol / Business Checks
Kelley	FC	12/06/20	Sun	10:15	11:10	55	0	0	0	0	Patrol
Kelley	FC	12/06/20	Sun	13:10	14:20	70	0	0	0	0	Patrol
Kruse	FC	12/06/20	Sun	15:30	16:30	60	0	0	0	0	Patrol
Carey	FC	12/06/20	Sun	20:45	21:45	60	0	0	0	0	Patrol
Judkins	FC	12/06/20	Sun	20:00	22:00	120	0	0	0	0	Patrol
Carey	FC	12/07/20	Mon	1:15	1:30	15	0	0	0	0	Patrol / Business Checks
Peters	FC	12/07/20	Mon	7:15	9:00	105	0	0	0	0	Patrol / Scool Patrol
Peters	FC	12/07/20	Mon	11:00	11:45	45	0	0	0	0	Patrol
Peters	FC	12/07/20	Mon	15:00	16:00	60	0	0	0	0	Patrol / School Patrol
Vacha	FC	12/07/20	Mon	18:40	19:40	60	0	0	0	0	Patrol
Vacha	FC	12/07/20	Mon	20:00	21:10	70	0	0	0	0	PD Accident
Spilinek	FC	12/07/20	Mon	20:00	20:15	15	0	0	0	0	Patrol / Car in a ditch-pulled out
Spilinek	FC	12/07/20	Mon	20:15	21:15	60	0	0	0	0	Patrol
						2735	0	0	1	0	
Vacha	FC	12/08/20	Tues	1:55	2:25	30	0	0	0	0	Patrol/Business Checks
Bebensee	FC	12/08/20	Tues	6:50	8:50	120	0	0	0	0	Patrol / School Patrol
Bebensee	FC	12/08/20	Tues	14:55	15:40	45	0	0	0	0	Patrol / School Patrol
Shawn	FC	12/08/20	Tues	19:15	19:45	30	0	0	0	0	Patrol
Shawn	FC	12/08/20	Tues	21:45	23:00	75	0	0	0	0	Patrol
Byelick	FC	12/09/20	Wed	7:45	8:00	15	0	0	0	0	Patrol
Shawn	FC	12/09/20	Wed	1:40	3:00	80	0	0	0	0 s	iness Checks/Cherry Hill Unlocked
Spilinek	FC	12/09/20	Wed	0:00	1:00	60	0	0	0	0	Patrol
Kruse	FC	12/09/20	Wed	6:45	8:15	90	0	0	0	0	Patrol
Kruse	FC	12/09/20	Wed	11:00	12:00	60	0	0	0	0	Patrol
Anderson	FC	12/09/20	Wed	19:45	20:20	35	0	0	0	0	Patrol
Anderson	FC	12/09/20	Wed	22:00	22:20	20	0	0	0	0	Patrol
Anderson	FC	12/09/20	Wed	22:35	23:10	35	0	0	0	0	Patrol
Judkins	FC	12/10/20	Thurs	2:50	3:50	60	0	0	0	0	Patrol
Anderson	FC	12/10/20	Thurs	2:55	3:30	35	0	0	0	0	Patrol / Business Checks
Willis	FC	12/10/20	Thurs	6:10	6:30	20	0	0	0	0	Patrol
Kelley	FC	12/10/20	Thurs	7:25	8:55	90	0	0	0	0	Patrol / School Patrol
Kelley	FC	12/10/20	Thurs	14:05	15:15	70	0	0	0	0	Patrol / School Patrol
Judkins	FC	12/10/20	Thurs	19:55	21:00	65	0	0	0	0	Patrol
Carey	FC	12/10/20	Thurs	19:50	21:00	70	0	0	0	0	Patrol

Carey	FC	12/11/20	Fri	0:20	0:45	25	0	0	0	0	Patrol
Carey	FC	12/11/20	Fri	1:25	2:00	35	0	0	0	0	Patrol / Business Checks
Willis	FC	12/11/20	Fri	7:10	7:35	25	0	0	0	0	Patrol
Peters	FC	12/11/20	Fri	7:40	8:40	60	0	0	0	0	Patrol / School Patrol
Peters	FC	12/11/20	Fri	13:45	14:45	60	0	0	0	0	Patrol
Spilinek	FC	12/11/20	Fri	20:45	22:05	80	0	0	0	0	Patrol / Barking dog
Vacha	FC	12/11/20	Fri	20:40	23:40	180	0	0	0	0	Patrol
Thallas	FC	12/11/20	Fri	11:15	12:15	60	0	0	0	0	Patrol
Vacha	FC	12/12/20	Sat	2:40	3:00	20	0	0	0	0	Patrol
Vacha	FC	12/12/20	Sat	2:40	2:50	10	0	0	0	0	Patrol / Business Checks
Bebensee	FC	12/12/20	Sat	6:40	7:40	60	0	0	0	0	Patrol
Bebensee	FC	12/12/20	Sat	9:55	10:55	60	0	0	0	0	Patrol
Bebensee	FC	12/12/20	Sat	13:10	13:40	30	0	0	0	0	Patrol
Halperin	FC	12/12/20	Sat	18:45	20:00	75	0	0	0	0	Patrol
Halperin	FC	12/12/20	Sat	21:00	22:00	60	0	0	0	0	Patrol
Thallas	FC	12/12/20	Sat	13:00	13:45	45	0	0	0	0	Patrol
Shawn	FC	12/12/20	Sat	21:30	22:00	30	0	0	0	0	Patrol
Halperin	FC	12/13/20	Sun	0:00	0:45	45	0	0	0	0	Patrol
Thallas	FC	12/13/20	Sun	13:15	14:00	45	0	0	0	0	Patrol
Shawn	FC	12/13/20	Sun	4:10	4:40	30	0	0	0	0	Patrol
Peters	FC	12/13/20	Sun	7:05	8:35	90	0	0	0	0	Patrol
Peters	FC	12/13/20	Sun	12:15	13:00	45	0	0	0	0	Patrol
Peters	FC	12/13/20	Sun	16:00	16:45	45	0	0	0	0	Patrol
Vacha	FC	12/13/20	Sun	19:20	20:05	45	0	0	0	0	Patrol
Vacha	FC	12/13/20	Sun	20:20	20:35	15	0	0	0	0	Patrol
Vacha	FC	12/13/20	Sun	23:50	0:55	65	0	0	0	0	Patrol
Dein	FC	12/14/20	Mon	7:15	8:15	60	0	0	0	0	Patrol
Dein	FC	12/14/20	Mon	9:05	9:20	15	0	0	0	0	Patrol
Dein	FC	12/14/20	Mon	11:45	12:15	30	0	0	0	0	Patrol
Dein	FC	12/14/20	Mon	14:30	15:00	30	0	0	0	0	Patrol
Dein	FC	12/14/20	Mon	15:35	15:50	15	0	0	0	0	Patrol
Judkins	FC	12/14/20	Mon	20:15	20:45	30	0	0	0	0	Patrol
Judkins	FC	12/14/20	Mon	22:50	23:20	30	0	0	0	0	Patrol
Vacha	FC	12/14/20	Mon	0:40	0:50	10	0	0	0	0	Patrol / Business Checks
Vacha	FC	12/14/20	Mon	4:25	5:25	60	0	0	0	0	Patrol
Anderson	FC	12/14/20	Mon	20:10	20:45	35	0	0	0	0	Patrol
Anderson	FC	12/14/20	Mon	21:05	21:30_	25	0	0	0	0	Patrol
						2785	0	0	0	0	

Anderson	FC	12/15/20	Tues	1:20	2:30	70	0	0	0	0	Patrol / Business Checks
Kelley	FC	12/15/20	Tues	7:30	8:15	45	0	0	0	0	Patrol / School Patrol
Kruse	FC	12/15/20	Tues	9:00	10:00	60	Ö	0	0	0	Patrol
Kruse	FC	12/15/20	Tues	13:30	14:30	60	Ö	0	0	0	Patrol
Anderson	FC	12/15/20	Tues	19:20	19:50	30	Ö	Ö	0	0	Patrol
Anderson	FC	12/15/20	Tues	22:50	23:25	35	Ö	Ö	0	0	Patrol
Carey	FC	12/15/20	Tues	19:05	20:05	60	Ö	Ö	0	0	Patrol
Carey	FC	12/15/20	Tues	23:45	0:15	30	0	0	0	0	Patrol
Carey	FC	12/15/20	Tues	1:50	2:30	40	0	0	0	0	Patrol / Business Checks
Carey	FC	12/15/20	Tues	4:25	4:30	5	0	0	0	0	Patrol
Bebensee	FC	12/16/20	Wed	7:10	8:10	60	0	0	0	0	Patrol / School Patrol
Bebensee	FC	12/16/20	Wed	11:25	12:10	45	0	0	0	0	Patrol
Bebensee	FC	12/16/20	Wed	16:40	17:10	30	0	0	0	0	Patrol
Kelley	FC	12/16/20	Wed	20:35	21:35	60	0	0	0	0	Patrol
Shawn	FC	12/16/20	Wed	19:45	20:45	60	0	0	0	0	Patrol
Shawn	FC	12/16/20	Wed	22:30	23:00	30	0	0	0	0	Patrol
Thallas	FC	12/16/20	Wed	9:35	10:55	80	0	0	0	0	Patrol
Kelley	FC	12/10/20	Thurs	1:00	1:15	15	0	0	0		oise Complaint / Welfare check
Shawn	FC	12/17/20	Thurs	1:10	1:40	30	0	0	0	0	
Shawn	FC	12/17/20	Thurs	4:15	4:45	30	0	0	0	0	Noise Complaint Patrol
Thallas	FC	12/17/20	Thurs	12:10	13:40	90	0	0	0	0	Patrol
Byelick	FC	12/17/20	Thurs	6:35	8:05	90	0	0	0		
Willis	FC	12/17/20	Thurs	7:10	7:25	90 15	0	0	0		ol / HS Choir Concert walk through Patrol
Peters	FC	12/17/20	Thurs	8:20	9:20	60		0	0	0	
Vacha	FC	12/17/20	Thurs	20:20	21:20	60	0	0	0	0	Patrol
	FC	12/17/20	Thurs			15	0	0			Patrol
Vacha				20:55	21:10		0		0		Suspicious vehicle / No activity
Willis	FC	12/17/20	Thurs	6:05	6:25	20	0	0	0	0	Patrol
Dein	FC	12/17/20	Thurs	7:20	8:30	70	0	0	0	0	Patrol
Dein	FC	12/17/20	Thurs	11:15	11:45	30	0	0	0	0	Patrol
Dein	FC	12/17/20	Thurs	13:40	14:10	30	0	0	0	0	Patrol
Vacha	FC	12/18/20	Fri	1:55	2:30	35	0	0	0	0	Business Checks
Smith	FC	12/18/20	Fri	20:40	22:20	100	0	0	0	0	Patrol
Smith	FC	12/18/20	Fri	23:50	1:30	100	0	0	0	0	Patrol
Anderson	FC	12/18/20	Fri	19:50	20:30	40	0	0	0	0	Patrol
Anderson	FC	12/19/20	Sat	0:40	1:00	20	0	0	0	0	Patrol
Anderson	FC	12/19/20	Sat	1:55	3:00	65	0	0	0	0	Patrol / Business Checks
Dorau	FC	12/19/20	Sat	18:15	20:15	120	0	0	0	0	Patrol
Anderson	FC	12/19/20	Sat	21:55	22:25	30	0	0	0	0	Patrol

Carey	FC	12/19/20	Sat	22:15	22:25	10	0	0	0	0	Patrol
Carey	FC	12/20/20	Sun	0:20	0:55	35	0	0	0	0	Patrol
Carey	FC	12/20/20	Sun	4:15	4:35	20	0	0	0	0	Patrol / Business Checks
Dein	FC	12/20/20	Sun	7:45	8:45	60	0	0	0	0	Patrol
Dein	FC	12/20/20	Sun	11:20	11:50	30	0	0	0	0	Patrol
Dein	FC	12/20/20	Sun	14:30	15:00	30	0	0	0	0	Patrol
Kruse	FC	12/20/20	Sun	6:30	7:00	30	0	0	0	0	Patrol
Kruse	FC	12/20/20	Sun	9:30	10:00	30	0	0	0	0	Patrol
Anderson	FC	12/20/20	Sun	19:45	20:45	60	0	0	0	0	Patrol / Welfare Check
Anderson	FC	12/20/20	Sun	22:15	23:00	45	0	0	0	0	Patrol
Anderson	FC	12/21/20	Mon	1:10	2:30	80	0	0	0	0	Patrol / Business Checks
Bebensee	FC	12/21/20	Mon	7:40	9:10	90	0	0	0	0	Patrol / School Patrol
Bebensee	FC	12/21/20	Mon	12:30	12:40	10	0	0	0	0	Patrol
Bebensee	FC	12/21/20	Mon	14:40	15:40	60	0	0	0	0	Patrol / School Patrol
Thallas	FC	12/21/20	Mon	13:40	14:30	50	0	0	0	0	Patrol
Spilinek	FC	12/21/20	Mon	20:00	21:10	70	0	0	0	0	Patrol
Shawn	FC	12/21/20	Mon	19:35	20:00	25	0	0	0	0	Patrol
Shawn	FC	12/21/20	Mon	23:00	0:00	60	0	0	0	0	Patrol
Shawn	FC	12/21/20	Mon	2:45	3:45_	60	0	0	0	0	Patrol / Business Checks
						2720	0	0	0	0	
										U	
Peters	FC	12/22/20	Tues	7:05	8:20	75	0	0	0	0	Patrol / School Patrol
Carey	FC	12/22/20	Tues Tues	20:50	21:50	75 60	0 0	0 0		0 0	Patrol / School Patrol Patrol
Carey Vacha	FC FC	12/22/20 12/22/20		20:50 20:10	21:50 20:55	75 60 45	0 0 0	0 0 0	0 0 0	0 0 0	
Carey Vacha Thallas	FC FC	12/22/20 12/22/20 12/22/20	Tues Tues Tues	20:50 20:10 12:10	21:50 20:55 13:40	75 60 45 90	0 0 0 0	0 0 0 0	0 0 0 0	0 0 0 0	Patrol
Carey Vacha	FC FC FC	12/22/20 12/22/20 12/22/20 12/23/20	Tues Tues	20:50 20:10 12:10 1:40	21:50 20:55 13:40 3:15	75 60 45 90 95	0 0 0	0 0 0	0 0 0	0 0 0 0	Patrol Patrol
Carey Vacha Thallas	FC FC FC FC	12/22/20 12/22/20 12/22/20 12/23/20 12/23/20	Tues Tues Tues	20:50 20:10 12:10 1:40 2:30	21:50 20:55 13:40 3:15 2:40	75 60 45 90 95 10	0 0 0 0 0	0 0 0 0 0	0 0 0 0	0 0 0 0 0	Patrol Patrol Patrol
Carey Vacha Thallas Vacha	FC FC FC	12/22/20 12/22/20 12/22/20 12/23/20	Tues Tues Tues Wed	20:50 20:10 12:10 1:40	21:50 20:55 13:40 3:15	75 60 45 90 95 10 35	0 0 0 0 0	0 0 0 0	0 0 0 0	0 0 0 0	Patrol Patrol Patrol Patrol
Carey Vacha Thallas Vacha Vacha	FC FC FC FC FC FC	12/22/20 12/22/20 12/22/20 12/23/20 12/23/20 12/23/20 12/23/20	Tues Tues Tues Wed Wed	20:50 20:10 12:10 1:40 2:30 6:35 10:35	21:50 20:55 13:40 3:15 2:40 7:10 11:35	75 60 45 90 95 10 35 60	0 0 0 0 0	0 0 0 0 0	0 0 0 0 0	0 0 0 0 0	Patrol Patrol Patrol Patrol Patrol / Business Checks
Carey Vacha Thallas Vacha Vacha Kelley	FC FC FC FC FC	12/22/20 12/22/20 12/22/20 12/23/20 12/23/20 12/23/20	Tues Tues Tues Wed Wed Wed	20:50 20:10 12:10 1:40 2:30 6:35	21:50 20:55 13:40 3:15 2:40 7:10 11:35 16:15	75 60 45 90 95 10 35 60	0 0 0 0 0 0	0 0 0 0 0 0	0 0 0 0 0 0	0 0 0 0 0	Patrol Patrol Patrol Patrol / Business Checks Patrol
Carey Vacha Thallas Vacha Vacha Kelley Kelley	FC FC FC FC FC FC	12/22/20 12/22/20 12/22/20 12/23/20 12/23/20 12/23/20 12/23/20	Tues Tues Tues Wed Wed Wed Wed	20:50 20:10 12:10 1:40 2:30 6:35 10:35	21:50 20:55 13:40 3:15 2:40 7:10 11:35	75 60 45 90 95 10 35 60 15	0 0 0 0 0 0 0	0 0 0 0 0 0	0 0 0 0 0 0	0 0 0 0 0 0	Patrol Patrol Patrol Patrol Patrol Patrol / Business Checks Patrol Patrol
Carey Vacha Thallas Vacha Vacha Kelley Kelley Kelley	FC FC FC FC FC FC	12/22/20 12/22/20 12/23/20 12/23/20 12/23/20 12/23/20 12/23/20 12/23/20	Tues Tues Tues Wed Wed Wed Wed Wed	20:50 20:10 12:10 1:40 2:30 6:35 10:35 16:00	21:50 20:55 13:40 3:15 2:40 7:10 11:35 16:15	75 60 45 90 95 10 35 60	0 0 0 0 0 0 0	0 0 0 0 0 0 0	0 0 0 0 0 0 0	0 0 0 0 0 0	Patrol Patrol Patrol Patrol Patrol / Business Checks Patrol Patrol Patrol
Carey Vacha Thallas Vacha Vacha Kelley Kelley Kruse	FC FC FC FC FC FC FC	12/22/20 12/22/20 12/23/20 12/23/20 12/23/20 12/23/20 12/23/20 12/23/20 12/23/20	Tues Tues Tues Wed Wed Wed Wed Wed	20:50 20:10 12:10 1:40 2:30 6:35 10:35 16:00 11:30	21:50 20:55 13:40 3:15 2:40 7:10 11:35 16:15 12:30	75 60 45 90 95 10 35 60 15	0 0 0 0 0 0 0	0 0 0 0 0 0 0	0 0 0 0 0 0 0	0 0 0 0 0 0 0	Patrol Patrol Patrol Patrol Patrol / Business Checks Patrol Patrol Patrol Patrol Patrol Patrol
Carey Vacha Thallas Vacha Vacha Kelley Kelley Kruse Carey	FC FC FC FC FC FC FC FC	12/22/20 12/22/20 12/23/20 12/23/20 12/23/20 12/23/20 12/23/20 12/23/20 12/23/20 12/23/20	Tues Tues Wed Wed Wed Wed Wed Wed	20:50 20:10 12:10 1:40 2:30 6:35 10:35 16:00 11:30 19:40	21:50 20:55 13:40 3:15 2:40 7:10 11:35 16:15 12:30 20:40	75 60 45 90 95 10 35 60 15 60	0 0 0 0 0 0 0 0	0 0 0 0 0 0 0 0	0 0 0 0 0 0 0 0	0 0 0 0 0 0 0	Patrol Patrol Patrol Patrol Patrol / Business Checks Patrol Patrol Patrol Patrol Patrol Patrol Patrol Patrol
Carey Vacha Thallas Vacha Vacha Kelley Kelley Kelley Kruse Carey Carey	FC FC FC FC FC FC FC FC FC	12/22/20 12/22/20 12/23/20 12/23/20 12/23/20 12/23/20 12/23/20 12/23/20 12/23/20 12/23/20 12/23/20	Tues Tues Wed	20:50 20:10 12:10 1:40 2:30 6:35 10:35 16:00 11:30 19:40 23:50	21:50 20:55 13:40 3:15 2:40 7:10 11:35 16:15 12:30 20:40 0:50	75 60 45 90 95 10 35 60 15 60 60	0 0 0 0 0 0 0 0	0 0 0 0 0 0 0 0	0 0 0 0 0 0 0 0	0 0 0 0 0 0 0 0	Patrol Patrol Patrol Patrol Patrol / Business Checks Patrol Patrol Patrol Patrol Patrol Patrol Patrol Patrol Patrol
Carey Vacha Thallas Vacha Vacha Kelley Kelley Kruse Carey Carey Anderson	FC FC FC FC FC FC FC	12/22/20 12/22/20 12/23/20 12/23/20 12/23/20 12/23/20 12/23/20 12/23/20 12/23/20 12/23/20 12/23/20 12/23/20	Tues Tues Wed	20:50 20:10 12:10 1:40 2:30 6:35 10:35 16:00 11:30 19:40 23:50 22:10	21:50 20:55 13:40 3:15 2:40 7:10 11:35 16:15 12:30 20:40 0:50 23:10	75 60 45 90 95 10 35 60 15 60 60	0 0 0 0 0 0 0 0	0 0 0 0 0 0 0 0	0 0 0 0 0 0 0 0 0	0 0 0 0 0 0 0 0 0 0 0	Patrol Patrol Patrol Patrol Patrol / Business Checks Patrol
Carey Vacha Thallas Vacha Vacha Kelley Kelley Kelley Kruse Carey Carey Anderson Carey	FC FC FC FC FC FC FC FC	12/22/20 12/22/20 12/23/20 12/23/20 12/23/20 12/23/20 12/23/20 12/23/20 12/23/20 12/23/20 12/23/20 12/23/20 12/23/20 12/23/20	Tues Tues Wed	20:50 20:10 12:10 1:40 2:30 6:35 10:35 16:00 11:30 19:40 23:50 22:10 1:40	21:50 20:55 13:40 3:15 2:40 7:10 11:35 16:15 12:30 20:40 0:50 23:10 1:55	75 60 45 90 95 10 35 60 15 60 60 60	0 0 0 0 0 0 0 0	0 0 0 0 0 0 0 0	0 0 0 0 0 0 0 0 0	0 0 0 0 0 0 0 0 0 0 0 0	Patrol Patrol Patrol Patrol Patrol / Business Checks Patrol
Carey Vacha Thallas Vacha Vacha Kelley Kelley Kelley Kruse Carey Carey Anderson Carey Dein	FC FC FC FC FC FC FC FC FC	12/22/20 12/22/20 12/23/20 12/23/20 12/23/20 12/23/20 12/23/20 12/23/20 12/23/20 12/23/20 12/23/20 12/23/20 12/23/20 12/24/20 12/24/20	Tues Tues Wed Wed Wed Wed Wed Wed Wed Wed Wed Thurs Thurs	20:50 20:10 12:10 1:40 2:30 6:35 10:35 16:00 11:30 19:40 23:50 22:10 1:40 8:20	21:50 20:55 13:40 3:15 2:40 7:10 11:35 16:15 12:30 20:40 0:50 23:10 1:55 9:20	75 60 45 90 95 10 35 60 15 60 60 15 60	0 0 0 0 0 0 0 0 0	0 0 0 0 0 0 0 0 0	0 0 0 0 0 0 0 0 0	0 0 0 0 0 0 0 0 0 0 0 0 0	Patrol Patrol Patrol Patrol Patrol Patrol / Business Checks Patrol
Carey Vacha Thallas Vacha Vacha Kelley Kelley Kelley Kruse Carey Carey Anderson Carey Dein Dein	FC	12/22/20 12/22/20 12/23/20 12/23/20 12/23/20 12/23/20 12/23/20 12/23/20 12/23/20 12/23/20 12/23/20 12/23/20 12/24/20 12/24/20 12/24/20	Tues Tues Wed Wed Wed Wed Wed Wed Wed Wed Thurs Thurs	20:50 20:10 12:10 1:40 2:30 6:35 10:35 16:00 11:30 19:40 23:50 22:10 1:40 8:20 13:05	21:50 20:55 13:40 3:15 2:40 7:10 11:35 16:15 12:30 20:40 0:50 23:10 1:55 9:20 13:35	75 60 45 90 95 10 35 60 15 60 60 60 15 60	0 0 0 0 0 0 0 0 0	0 0 0 0 0 0 0 0 0	0 0 0 0 0 0 0 0 0	0 0 0 0 0 0 0 0 0 0 0 0 0 0 0	Patrol Patrol Patrol Patrol Patrol Patrol / Business Checks Patrol

Byelick	FC	12/24/20	Thurs	21:00	22:00	60	0	0	0	0	Patrol
Byelick	FC	12/24/20	Thurs	0:45	1:45	60	0	0	0	0	Patrol / Business Checks
Anderson		12/24/20	Thurs	4:40	5:10	30	0	0	0	0	Patrol
Bebensee		12/25/20	Fri	8:00	9:00	60	0	0	0	0	Patrol
Bebensee		12/25/20	Fri	10:40	11:40	60	0	0	0	0	Patrol
Thallas	FC	12/25/20	Fri	16:20	16:50	30	0	0	0	0	Patrol
Spilinek	FC	12/25/20	Fri	20:35	21:35	60	0	0	0	0	Patrol
Spilinek	FC	12/25/20	Fri	22:30	1:15	165	0	0	0	0	Disturbance
Vacha	FC	12/25/20	Fri	18:30	19:05	35	0	0	0	0	Patrol
Vacha	FC	12/25/20	Fri	19:30	1:15	345	0	0	1	0	Patrol / Physical Disturbance
Vacha	FC	12/26/20	Sat	1:55	2:30	35	0	0	0	0	Patrol / Business Checks
Peters	FC	12/26/20	Sat	6:45	8:00	75	0	0	0	0	Patrol
Peters	FC	12/26/20	Sat	11:00	12:00	60	0	0	0	0	Patrol
Peters	FC	12/26/20	Sat	15:45	16:30	45	0	0	0	0	Patrol
Spilinek	FC	12/26/20	Sat	20:55	21:45	50	0	0	0	0	Patrol
Spilinek	FC	12/26/20	Sat	4:55	5:25	30	0	0	0	0	Patrol
Thallas	FC	12/26/20	Sat	12:00	13:00	60	0	0	0	0	Patrol
Thallas	FC	12/27/20	Sun	10:00	11:00	60	0	0	0	0	Patrol
Bebensee	FC	12/27/20	Sun	6:30	7:40	70	0	0	0	0	Patrol
Bebensee	FC	12/27/20	Sun	11:15	12:05	50	0	0	0	0	Patrol
Bebensee	FC	12/27/20	Sun	16:30	17:00	30	0	0	0	0	Patrol
Spilinek	FC	12/27/20	Sun	21:05	21:35	30	0	0	0	0	Patrol
Shawn	FC	12/27/20	Sun	18:30	19:30	60	0	0	0	0	Patrol
Spilinek	FC	12/28/20	Mon	0:00	0:25	25	0	0	0	0	Patrol
Shawn	FC	12/28/20	Mon	2:15	3:45	90	0	0	0	0	Patrol / Business Checks
Kelley	FC	12/28/20	Mon	8:25	10:05	100	0	0	0	0	Patrol
Byelick	FC	12/28/20	Mon	10:55	11:25	30	0	0	0	0	Patrol
Byelick	FC	12/28/20	Mon	11:50	12:20	30	0	0	0	0	Patrol
Shawn	FC	12/28/20	Mon	18:30	19:30	60	0	0	0	0	Patrol
Kelley	FC	12/28/20	Mon	8:25	10:05	100	0	0	0	0	Patrol
Anderson	FC	12/28/20	Mon	21:40	22:45	65	0	0	0	0	Patrol
Carey	FC	12/28/20	Mon	19:45	20:45	60	0	0	0	0	Patrol
Carey	FC	12/28/20	Mon	23:40	0:05	25	0	0	0	0	Patrol
						3045	0	0	1	0	
Shawn	FC	12/29/20	Tues	2:15	3:45	90	0	0	0	0	Patrol / Business Checks
Carey	FC	12/29/20	Tues	3:00	3:45	45	0	0	0	0	Patrol / Business Checks
Carey	FC	12/29/20	Tues	4:45	4:55	10	0	0	0	0	Patrol
Dein	FC	12/29/20	Tues	7:40	8:40	60	0	0	0	0	Patrol

Dein	FC	12/29/20	Tues	12:10	13:30	80	0	0	0	0	Patrol
Byelick	FC	12/29/20	Tues	8:15	9:45	90	0	0	0	0	Patrol
Kelley	FC	12/29/20	Tues	11:55	12:40	45	0	0	0	0	Search Warrant / Assisted
Ashley	FC	12/29/20	Tues	19:10	21:00	110	0	0	0	0	Patrol
Anderson	FC	12/29/20	Tues	22:05	23:05	60	0	0	0	0	Patrol
Anderson	FC	12/30/20	Wed	1:15	2:40	85	0	0	0	0	Patrol / Business Checks
Peters	FC	12/30/20	Wed	8:05	9:05	60	0	0	0	0	Patrol
Peters	FC	12/30/20	Wed	12:15	13:00	45	0	0	0	0	Patrol
Peters	FC	12/30/20	Wed	15:35	16:30	55	0	0	0	0	Patrol
Spilinek	FC	12/30/20	Wed	21:00	23:35	155	0	0	0	0	Patrol
Vacha	FC	12/30/20	Wed	20:10	23:30	200	0	0	0	0	Patrol
Vacha	FC	12/31/20	Thurs	3:40	4:10	30	0	0	0	0	Patrol / Business checks
Spilinek	FC	12/31/20	Thurs	19:50	21:15	85	0	0	0	0	Patrol
Byelick	FC	12/31/20	Thurs	20:40	21:40	60	0	0	0	0	Patrol
Byelick	FC	12/31/20	Thurs	22:55	23:35	40	0	0	0	0	Patrol
-						1405	0	0	0	0	
						12690	0	0	2	0	

Check Approval List

1/15/2021 1:18:52	PM	City of Fort	Page 1 of 1		
Pay# Vend#	<u>Vendor Name</u>	<u>Invoice</u>	<u>Description</u>	Due Date	<u>Amount</u>
784 485	2 RIVERS HSA-HELMANDOLLAR	HSA2021	2021 HSA CONTRIBUTION	1/15/2021	4,000.00
785 555	2 RIVERS HSA-KNIGHT	HSA2021	2021 HSA CONTRIBUTION	1/15/2021	4,000.00
786 574	2 RIVERS HSA-KOUGIAS	HSA2021	2021 HSA CONTRIBUTION	1/15/2021	4,000.00
787 538	2 RIVERS HSA-STEVENS	HSA2021	2021 HSA CONTRIBUTION	1/15/2021	4,000.00
788 639	2 RIVERS-TIMOTHY NELSON	HSA2021	2021 HSA CONTRIBUTION	1/15/2021	4,000.00
804 6	ABE'S TRASH SERVICE, INC.	1922001	TRASH SERVICE-DEC	1/20/2021	200.95
771 602	ACCESS SYSTEMS	INV950086	BASE RATE/OVERAGE/SUPPLY SH	1/5/2021	363.76
769 603	ACCESS SYSTEMS LEASING	28359264	STANDARD PYMT-COPIER	1/5/2021	187.44
775 576	AFLAC		AFLAC Pre Tax	1/15/2021	166.83
776 576	AFLAC		AFLAC Post Tax	1/15/2021	39.71
764 61	AMERICAN BROADBAND	010121	MONTHLY TELEPHONE/INTERNET		489.33
791 396	CONOCO FLEET	69376130	MONTHLY FUEL PURCHASES	1/22/2021	389.45
789 604	Ci SHIRTS	0210121	8 STREET BANNERS (WINTER)	1/18/2021	320.00
777 1	EFTPS		Soc Sec	1/15/2021	1,155.32
778 1	EFTPS		Medicare	1/15/2021	270.18
779 1	EFTPS		Federal	1/15/2021	809.24
762 18	ENTERPRISE MEDIA GROUP	185494	PUB HRG NOT 12.21.20	1/10/2021	13.50
763 18	ENTERPRISE MEDIA GROUP	185628	CC MTG NOT 12.21.20	1/14/2021	9.00
800 18	ENTERPRISE MEDIA GROUP	185853	PC MTG NOT 01.04.21	1/22/2021	15.75
801 18	ENTERPRISE MEDIA GROUP	185855	CC MTG MIN 12.21.20	1/24/2021	88.65
802 18	ENTERPRISE MEDIA GROUP	185936	PC MTG NOT 01.05.21	1/28/2021	8.55
799	GWORKS		3 MONTH READ ONLY LICENSE	1/9/2021	508.70
803 643	JDW MIDWEST, LLC	2012072	DECEMBER SERVICES	1/28/2021	1,022.82
772 773	JEO CONSULTING GROUP, INC. JEO CONSULTING GROUP, INC.	121511	2020 ADAMS ST CORRIDOR-PHAS		10,497.50
773 796	JEO CONSULTING GROUP, INC. JEO CONSULTING GROUP, INC.	121649 121887	FC GENERAL ENGINEERING	1/20/2021	3,743.75 825.00
790 797 9	M.U.D.	010621	FC ZONING ADMIN MONTHLY GAS BILL	1/22/2021 1/22/2021	395.24
797 9 761 201	MENARDS	74656	SHOP SUPPLIES & CHARGER	1/22/2021	236.52
768 28	NE PUBLIC HEALTH ENV LAB	534769	WATER TESTING	1/14/2021	500.00
780 2 780 2	NEBRASKA DEPARTMENT OF REVEN		State	1/15/2021	338.81
792 8	O.P.P.D.	012621	MONTHLY ELECTRIC	1/22/2021	2,633.16
795 421	ONE CALL CONCEPTS, INC	012021	MONTHLY LOCATES	1/22/2021	22.68
767 5	PAPIO-MISSOURI RIVER N. R. D.	121520	METER #1 & METER #2	1/9/2021	3,619.89
766 5	PAPIO-MISSOURI RIVER N. R. D.	121520-2	METER #3	1/9/2021	1,281.00
760 7	POSTMASTER		WA/SE BILLS-JAN	1/20/2020	150.15
770 131	QUILL CORPORATION	13015913	FILE FOLDER/TABS/TAPE	1/13/2021	57.56
794 68	S E SMITH & SONS	401746I	SILL SEALER/SCREWS	1/22/2021	112.34
774 578	ST JOHNS CATHOLIC CHURCH	010621	JESSE TREE DONATIONS	1/6/2021	240.00
798 427	TALBOT LAW OFFICE	123120	MONTHLY SERVICES	1/22/2021	245.00
781 3	THE AMERICAN FUNDS GROUP		IRA	1/15/2021	931.24
783 595	UNITED HEALTH CARE		DPIN	1/15/2021	4,514.42
765 577	VERIZON WIRELESS	986936365	MONTHLY CELL PHONES	1/9/2021	123.18
790 477	VISA	122520	MICROSOFT/ADOBE/MAIL/SUPPLIE		1,524.96
805 30	WASHINGTON COUNTY SHERIFF	012021	JANUARY SERVICES	1/20/2021	6,008.74
793 38	WASHINGTON COUNTY TREASURER		SALT/SAND	1/22/2021	869.00

\$64,929.32

Report Selection: Check Approval List - By Vendor
Date Range Selection: GL Posting Date
Starting Date: 1/1/2021 Ending Date: 1/31/2021

APPLICATION FOR PRELIMINARY PLAT FT. CALHOUN, NEBRASKA LEGAL DESCRIPTION AND GENERAL LOCATION Tax Lot 99, SE'/4 SW'/4, Section 2 TITN, LIZE, 6thpm, Fait Calhoun, Washington	CITY USE ONLY RECEIPT NO: DATE: PRELIMINARY PLAT #: 1 FEE PAID \$ 350 000000000000000000000000000000000
SUBDIVIDER Name: Ted Welchest Address: Po Box 388 Ft Calhoun NE 68023	AGENT (Authorized to act on Subdivider's behalf): Name: Address:
Telephone: (40)_ 672-2795 OWNER Name: Donna Jean Welchert Estate Address:	ANY OTHER ASSOCIATES:
Telephone: ()	Telephone: (40) 451-2088
NAME OF PRELIMINARY PLAT: Welchest Acres	NUMBER OF LOTS: 4
Does the subdivider have any interest in the land surround nature of such interest:	ding the preliminary plat? Yes No If yes, please describe the
 Will the preliminary plat require any zoning or other action to complete the development? Yes No If yes, please 	on (rezoning, Planned Development, conditional use, or vacations) describe the nature of the action:
City's Design Standards? Yes No X. If yes, please	of the Subdivision Regulations of the City of Ft. Calhoun or the e state each deviation, how the proposal meets the intent of the cepted (additional sheets may be added):
information: Hydrological and grade information to deter of proposed use and type of use; areas of habitation and structures, location and elevation of parking areas, us	a flood plain? Yes No_X. If yes, please include the following rmine frequency and extent of inundation of flood waters; location I employment to include location, size and floor elevation of any se, location and elevation of open space; all plans and other of the flood plain; amount of Fill Material brought into the flood ease in the flood plain. (additional sheets may be added).
Applicant's Signature:	Date: 17 /11/2020

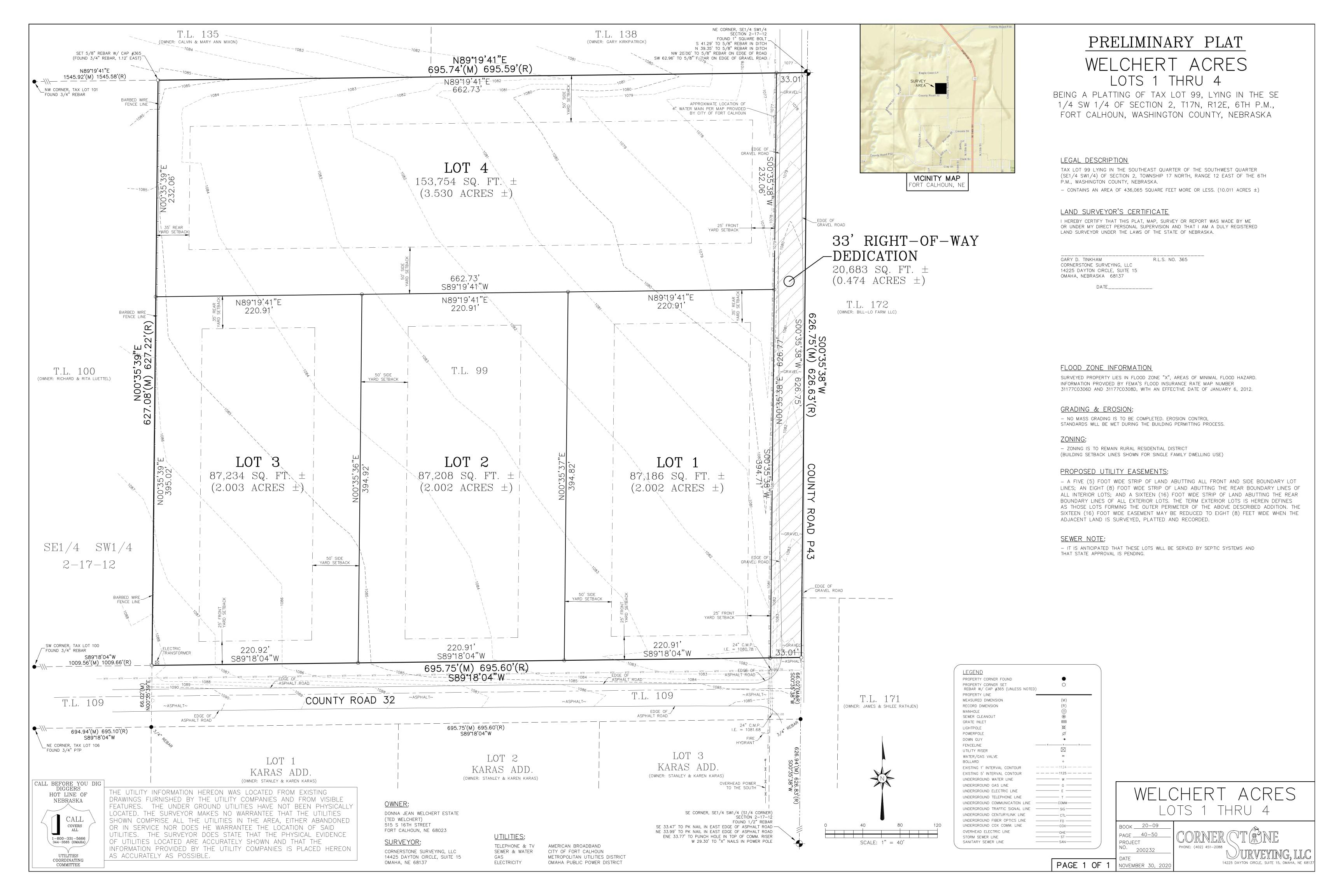
PRELIMINARY PLAT APPLICANT'S TECHNICAL CHECKLIST Ft. Calhoun, Nebraska

NAME OF F	PRELIMINARY PLAT:
LOCATION	OF SUCH PLAT:
REQUIREN	MENTS OF PRELIMINARY PLAT
	Name of Subdivision on each sheet
ā	Names and addresses of owners/applicants
	Names of adjacent property owners
ā	Name of engineer or surveyor
ō	Names of utility companies to be involved
ā	North arrow and graphic scale (according to sub-division regulations' specs)
	Date prepared
	A vicinity sketch at a scale no greater than one (1) inch = four hundred (400) feet and no smaller than one (1) inch = two thousand (2000) feet
	Sheet number and total number of sheets
	Contour lines (within and adjacent to subdivision, not greater than 2 feet intervals)
	Boundary lines of area to be subdivided and their bearings and distances, lot lines and lot numbers
	Is proposed use of preliminary plat in accordance with permitted City's zoning? Is a zoning action required?
	Existing and proposed streets or access easements to include:
	R.O.W. width (according to future land use and transportation plans)
	Paving width (according to future land use and transportation plans)
	☐ Approximate grades
	☐ Tangent length
	☐ Curve data and interior angle
	☐ Angle of Intersection
_	□ Name or number
	Sketch of future street system outside of plat where subdivision owns abutting land
	Utilities on and adjacent to the tract showing proposed connections to existing utilities. Rear easements for utility poles and wires shall be required whenever possible. All easements shall meet regulations set forth in subdivision regulations.
	Lot lines and dimensions; curvilinears should be noted as arc or chord
<u> </u>	Lot, block and outlot designation and total acreage of land to be subdivided and square feet in each lot
	Public areas for schools, parks, playgrounds or any other public uses
ā	All existing and proposed easements with locations, widths and distances
_	All existing and proposed sidewalks, pedestrian ways and bikeways
_	Location of all existing buildings and structures, easements, roads and major natural features on or within one
_	hundred (100) feet of the boundaries of, within/adjacent to on or within one hundred (100) feet of the proposed subdivision. Any other interest in land surrounding the preliminary plat?
	Minimum building set back lines
ū	Erosion and sediment control plan
õ	Certified accurate survey by engineer or professional land surveyor
<u> </u>	All plans and other information conform to the City's General Requirements and Minimum Standards of Design

PRELIMINARY PLAT APPLICANT'S TECHNICAL CHECKLIST (cont.) Ft. Calhoun, Nebraska

ADDITION	AL INFORMATION (to be shown on Preliminary Plat or on accompanying sheets)
000	Four (4) copies of Preliminary Plat and required supplementary material filed with City Clerk Submit plat thirty (30) days prior to the meeting of the Planning commission Copy of application, site plan, preliminary plat, etc to proper agencies and authorities for review [] City Engineer
IF PLAT IS	S LOCATED WITHIN THE FLOOD PLAIN
0	Hydrological and grade information to determine frequency and extent of inundation of flood waters Location of proposed use and type of use Areas of habitation and employment to include: Location size and floor elevation of any structures Location and elevation of parking areas
	☐ Use, location and elevation of open space Limits of the flood plain Amount of Fill Material brought into the flood plain A certificate that grading will not result in any increase in the flood plain
	ER INFORMATION OR COMMENTS RELATED TO THE PRELIMINARY PLAT: ditional sheet if necessary)
Applicant's	Signature(s): Date: Plulzoice

:				
				,
:				
:				



APPLICATION FOR FINAL PLAT FT. CALHOUN, NEBRASKA LEGAL DESCRIPTION AND GENERAL LOCATIO TEX Lot 99, SE'14 SW 14, Section 2 TITN, RIZE, 6th M., Foit Calhous Washington Co. NE	
SUBDIVIDER Name: Ted Welchert Address: Po Box 388 Ft. Calhoun NE 68023	AGENT (Authorized to act on Subdivider's behalf): Name: Address:
Telephone: (402) 672-7295 OWNER Name: Dong Jean Welshelt Estate Address:	ANY OFFICE ACCOUNTS
NAME OF FINAL PLAT: Welchest Acres	
b. Will the final plat require any zoning or other ac complete the development? Yes No If yes place	etion (rezoning, Planned Development, conditional use or vacations) to ease describe the nature of the action:
c. The final plat is based upon the preliminary plat for City Council on, 20, Resolution N	Melchest Acres, approved by the
d. Is the final plat consistent with the approved prelim the reasons therefore:	ninary plat? Yes 🔀 No If not, please explain the proposed changes and
e. Have all the improvements required by the prelin Commission's letter indicating the approval of the present the province of the present	ninary plat been completed? Yes No (Please check the Planning oreliminary plat.) If not, which improvements have not been completed:
Applicant's Signature: Date: /2/11/2020	

FINAL PLAT APPLICANT'S TECHNICAL CHECKLIST I't. Calhoun, Nebraska

NAME OF FINAL PLAT:
LOCATION OF SUCH PLAT:
REQUIREMENTS OF FINAL PLAT
 □ Name of subdivision □ Complete drawing on one sheet if possible □ Drawn in ink or photographed on Mylar □ Signatures in black opaque ink □ Blank margin of ½ inch and outline □ Scale of one (1) inch equals ten (10) feet or sufficient to show all required information clearly □ Number and total number of sheets - index sheet if more than two sheets □ Boundary of the subdivision shall be indicated □ Vicinity Map
CERTIFICATES AND ACKNOWLEDGMENTS
 □ Owner's acknowledgment and offer of dedication by all parties having titled interest or lien upon the lands □ Surveyor's certificate with legal description written in meets and bounds □ Planning Commission approval certificate □ Acknowledgment by Notary □ City Council approval and acceptance certificate □ Certificate of approval by City Engineer □ Certification of approval by the City Enforcement officer, when individual sewage disposal or water systems are to be installed □ Certification by the Mayor and City Clerk that plat is approved for recording by County Register of Deeds □ Certification that the Subdivider has complied with one of the following alternatives: □ Improvements have been installed in accordance with requirements of the subdivision ordinance □ A security bond or certified check filed with the City □ Subdivision Improvements Agreement along with sufficient surety has been filed □ All affidavits, certificates, acknowledgments, endorsements, dedications, and notarial seals as are required by Law and the provisions of the zoning ordinance and subdivision regulations. DATA REQUIRED ON THE FINAL PLAT
□ Sufficient data to determine all existing and placed stakes and to locate and retrace all lots, blocks, and parcels, Include: □ Bearings of lines □ Radii, arcs and central angles of all curves with dimensions to the nearest second □ All dimensions shall be to the nearest .01 of a foot □ Meets or exceeds the "minimum standards of surveys" □ Location and description of monuments □ Lot numbers, square footage, outlot, block dimensions, and frontage dimensions □ Lot, outlot, and block identification system □ Areas reserved for public use - must clearly identify which are private and which are public □ If park land for use of public, must have an outlot letter and be included in the dedication □ If park land is private, must state so and provide maintenance agreement

FINAL PLAT APPLICANT'S TECHNICAL CHECKLIST (cont.) Ft. Calhoun, Nebraska

☐ Purpose for which other than residential lots are dedicated or reserved
☐ Minimum building set back lines
☐ Locations and names of adjoining subdivisions and streets, adjoining unplatted properties with names and
addresses of adjoining owners of unplatted properties.
☐ Abutting streets, cul-de-sacs and alleys, whether public or private, must include the following:
Location
Names S
Centerline
Centerline radius
Length and interior angle of horizontal curves
Tangent length
Right-of-Way and paving widths (according to sub-division regulations, future land use and
transportation plans)
☐ Location, width and purpose of all easements (according to sub-division regulations)
☐ Location and identification of all section corners
☐ Total number of lots, outlots, and total number of acres in subdivision
☐ Cross-sections, profiles and grades of streets, gutters, curbs and sidewalks; with locations of all "in street
utilities" -drawn to City standards
☐ Protective covenants, when required
☐ Any interest in the land surrounding the plat
☐ Changes in zoning that may have been made
= Olangs in Boning and may have been made
REQUIRED ON EACH STREET
□ Name of Subdivision
□ Scale
□ North arrow and graphic scale
□ Date
Sheet number and total number of sheet comprising the subdivision
☐ Location of Subdivision (first sheet only)
DOCUMENTS REQUIRED
☐ Tax payment status form
☐ Special assessment status form
☐ Certificates of Title or Title Opinion
☐ Private restrictions or covenants, if necessary
☐ Prior to approval by the City Council, at least three signed reproducible copies (Mylar) of the final plat (2) 18" x
24", and one full size mylar with two additional signed copies. Copies of the original shall be prepared as
specified in this Ordinance.
[] City Council [] Papio-Missouri River NRD
[] City Council [] Papio-Missouri River NRD [] City Attorney [] NDOR
[] City Council [] Papio-Missouri River NRD [] City Attorney [] NDOR [] Fire Department [] FEMA
[] City Council [] Papio-Missouri River NRD [] City Attorney [] NDOR [] Fire Department [] FEMA [] County Engineer [] Planning Commission
[] City Council [] Papio-Missouri River NRD [] City Attorney [] NDOR [] Fire Department [] FEMA [] County Engineer [] Planning Commission [] County Health Department [] OPPD
[] City Council [] Papio-Missouri River NRD [] City Attorney [] NDOR [] Fire Department [] FEMA [] County Engineer [] Planning Commission
[] City Council [] Papio-Missouri River NRD [] City Attorney [] NDOR [] Fire Department [] FEMA [] County Engineer [] Planning Commission [] County Health Department [] OPPD
[] City Council [] Papio-Missouri River NRD [] City Attorney [] NDOR [] Fire Department [] FEMA [] County Engineer [] Planning Commission [] County Health Department [] OPPD [] School District [] other
[] City Council [] Papio-Missouri River NRD [] City Attorney [] NDOR [] Fire Department [] FEMA [] County Engineer [] Planning Commission [] County Health Department [] OPPD [] School District [] other
[] City Council [] Papio-Missouri River NRD [] City Attorney [] NDOR [] Fire Department [] FEMA [] County Engineer [] Planning Commission [] County Health Department [] OPPD [] School District [] other CONFORMS TO APPROVED PRELIMINARY PLAT ☐ Meets and bounds description
[] City Council [] Papio-Missouri River NRD [] City Attorney [] NDOR [] Fire Department [] FEMA [] County Engineer [] Planning Commission [] County Health Department [] OPPD [] School District [] other CONFORMS TO APPROVED PRELIMINARY PLAT ☐ Meets and bounds description ☐ Lot dimensions and configurations
[] City Council [] Papio-Missouri River NRD [] City Attorney [] NDOR [] Fire Department [] FEMA [] County Engineer [] Planning Commission [] County Health Department [] OPPD [] School District [] other CONFORMS TO APPROVED PRELIMINARY PLAT ☐ Meets and bounds description ☐ Lot dimensions and configurations ☐ Street names
[] City Council [] Papio-Missouri River NRD [] City Attorney [] NDOR [] Fire Department [] FEMA [] County Engineer [] Planning Commission [] County Health Department [] OPPD [] School District [] other CONFORMS TO APPROVED PRELIMINARY PLAT Meets and bounds description Lot dimensions and configurations Street names Street alignment
[] City Council [] Papio-Missouri River NRD [] City Attorney [] NDOR [] Fire Department [] FEMA [] County Engineer [] Planning Commission [] County Health Department [] OPPD [] School District [] other CONFORMS TO APPROVED PRELIMINARY PLAT ☐ Meets and bounds description ☐ Lot dimensions and configurations ☐ Street names

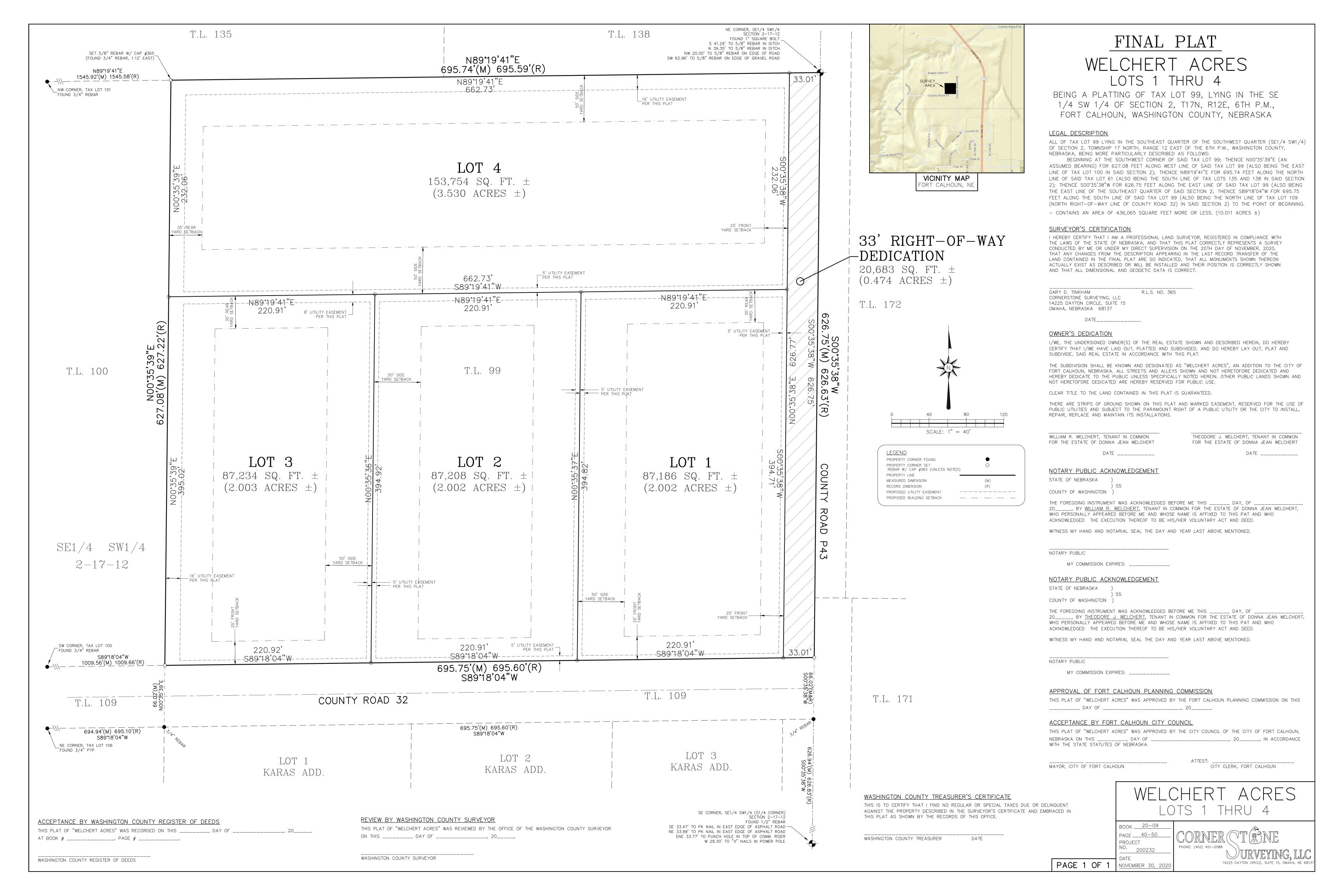
Page 3 of 4

FINAL PLAT APPLICANT'S TECHNICAL CHECKLIST (cont.) Ft. Calhoun, Nebraska

ANY OTHER	INFORMATION OR	COMMENTS RELATED	TO THE FINAL PLAT:

(Please use additional sheet if necessary)

Applicant's Signature(s):	Tell Cul	Date:
	12/11/2010	



SUBDIVISION FORT CALHOUN, WECHERT ACRES, REVIEW -ONSITE SEPTIC

Pollution Control Project



APPROVED

CAChes P.E.

NDEE Project No. 20SUB008 January 4, 2021

> Schoeneck, P.E. Prepared by: Jeffery N.

Owner: Ted Welchert - 515 5 16th St, PO Box 388, Fort Calhoun, NE 68023

RECEIVED

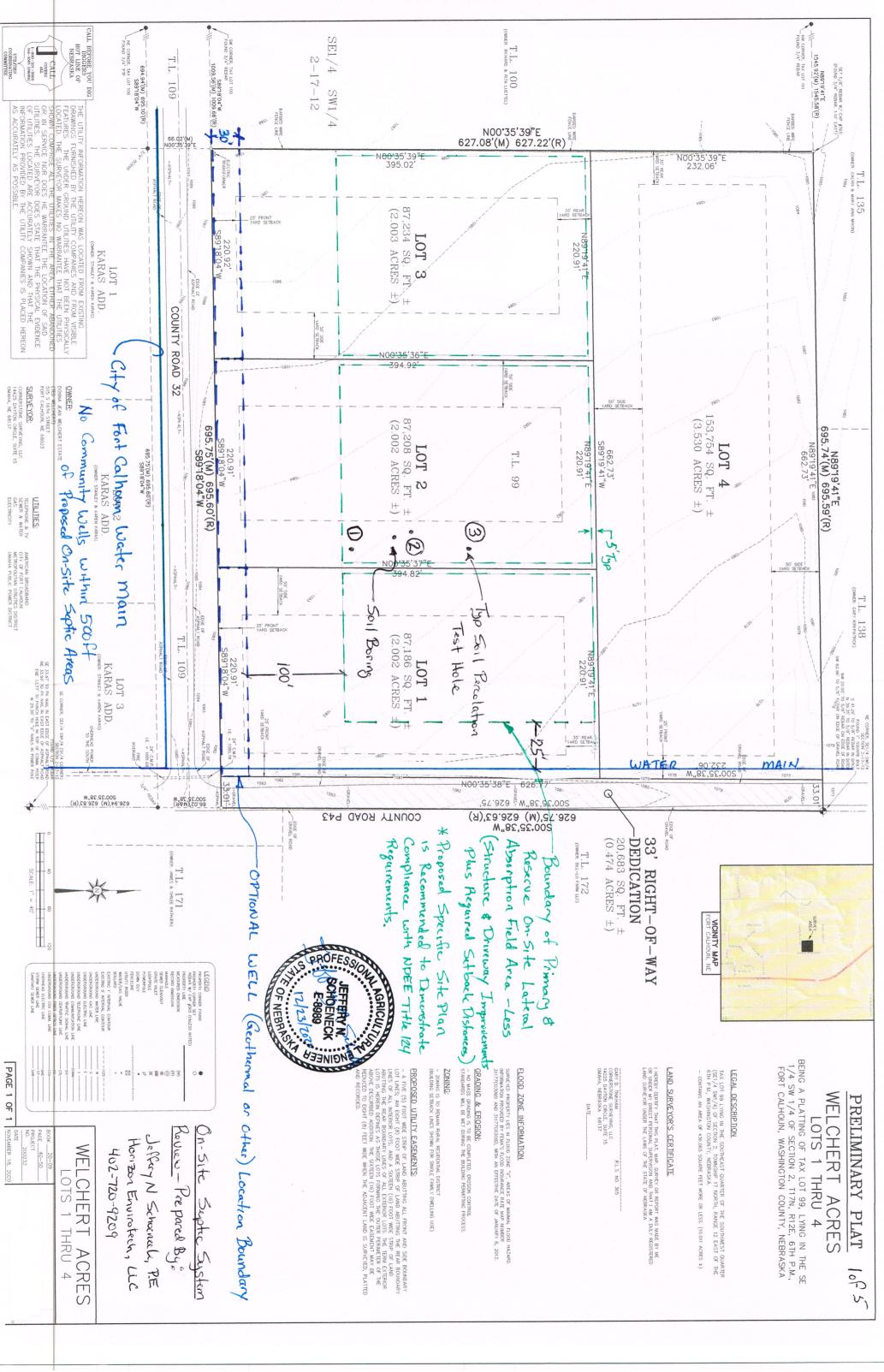
HORIZON ENVIROTECH, LLC

DEC 28 2020

REMONT, NE 68025 aska Dept of Environmental Quality 1291 COUNTY RD V

E-mail jeffhet@1791.com 12/23/2020





Owner Information:	rmation:								
Owner:	Ted Welchert	ert		Phone:	402-672-2295	95			
Address:	515 S 16th	St - PO Bo	515 S 16th St - PO Box 388, Fort Calhoun, NE	Calhoun, NE					
Location:	Proposed L	ot #2, Welc	Proposed Lot #2, Welchert Acres, Fort Calhoun, NE	Fort Calhou	n, NE				
Latitude	41.4683		Longitude	-96.0320					
Township		Range		Sec.		1/4 sec.			
County:	Washington					Area:		Acres	
Soil Boring		0 - 19" 19 - 25" 25 - 47" 47 - 63" 63 - 120"	VDGB Friable SiL Br Friable SiL Y/Br Fiable SiL Y/Br Fiable SiL w/few red/br & grey mottles Y/Br SiL w/mod to many red/br & grey mottles	VDGB Friable SiL Br Friable SiL Y/Br Fiable SiL Y/Br Fiable SiL w/few red/br & grey mottles	ed/br & grey	/ mottles			
	may indica	ate short-te	may indicate short-term/seasonal water table	al water tak	ole				
Test Dates					Test Day Weather	eather			
Start Date		End Date	hanner and		Weather Precipitation	PC None	Temp.	46 F	
Percolation test data:	test data:	12/10/20	Final Per	Final Percolation Readings	adings		Fir	Final Results	
	Hole		Start		End		Elapsed	Water	Percolation
Hole No.	Depth (in.)	Date Mo./Day	Time (Hr./Min.)	Water Level (in.)	(Hr./Min.)	Water Level (in.)	Time (Min.)	Level Drop (in.)	Rate (Min./Inch)
	30	12/10/20	10:55 AM	7.05	11:25 AM	4.90	30	2.15	14.0
2	30	12/10/20	10:56 AM	7.65	11:26 AM	5.10	30	2.55	11.8
ω	30	12/10/20	10:57 AM	7.40	11:27 AM	5.05	30	2.35	12.8
	Jeffery N.	Jeffery N. Schoeheck, P.E	S.C. Num. P.E E8989	99	Sum o	Sum of Percolation rates =	rates =	38.5	
	1291 Co Rd V Fremont, NE 68025 (402) 720-920	Co Rd V nt, NE 68025 (402) 720-9209		•	Z	Number of test holes =	holes =	ω	
									•
*If rate	es vary more	e than 20 m	*If rates vary more than 20 minutes/inch, do not average but use the slowest rate for design purposes	do not aver	age but use	the slowes	rate for de	sign purpos	ses.



Map Unit Legend

Washington County, Nebraska

8083—Monona silt loam, terrace, 0 to 2 percent slopes

Map Unit Setting

National map unit symbol: 2sy5r

Elevation: 1,020 to 1,280 feet

Mean annual precipitation: 29 to 33 inches Mean annual air temperature: 48 to 51 degrees F

Frost-free period: 145 to 165 days

Farmland classification: All areas are prime farmland

Map Unit Composition

Monona, terrace, and similar soils: 90 percent

Minor components: 10 percent

Estimates are based on observations, descriptions, and transects of the mapunit.

Description of Monona, Terrace

_andform: Stream terraces

Landform position (two-dimensional): Summit

Landform position (three-dimensional): Tread

Down-slope shape: Convex

Across-slope shape: Linear

Parent material: Fine-silty loess

Typical profile

Ap - 0 to 7 inches: silt loam

A - 7 to 15 inches: silt loam

Bw - 15 to 30 inches: silt loam C - 30 to 79 inches: silt loam

Properties and qualities

Slope: 0 to 2 percent

Depth to restrictive feature: More than 80 inches

Drainage class: Well drained

Runoff class: Low

Capacity of the most limiting layer to transmit water

(Ksat): Moderately low to moderately high (0.14 to 1.42 in/hr)

Depth to water table: More than 80 inches

Frequency of flooding: None

Frequency of ponding: None

Calcium carbonate, maximum content: 12 percent

Maximum salinity: Nonsaline to very slightly saline (0.0 to 2.0 mmhos/cm)

Available water capacity: Very high (about 12.9 inches)

Interpretive groups

_and capability classification (irrigated): 1

Land capability classification (nonirrigated):

ORDINANCE NO. 773

AN ORDINANCE TO APPROVE WELCHERT ACRES, A SUBDIVISION IN WASHINGTON COUNTY, NEBRASKA, CONSISTING OF LOTS ONE (1) THROUGH FOUR (4)

WHEREAS, William R. Welchert, Tenant in Common for the Estate of Donna Jean Welchert and Theodore J. Welchert, Tenant in Common for the Estate of Donna Jean Welchert, are the owners and record holder of title of Tax Lot 99, Section 2, Township 17N, Range 12E of the 6th P. M., Washington County, Nebraska, more fully described as the final plat of Welchert Acres, attached hereto; and

WHEREAS, Subdivider, William R. Welchert and Theodore J. Welchert have requested the City to approve a platting of said real property, which subdivision is set forth in the plat attached hereto; and

WHEREAS, the Planning Commission gave its recommendation and the City Council of the City of Fort Calhoun, Nebraska, has given its approval to the platting of said area of subdivision set forth in the final plat of Welchert Acres, attached hereto; and

WHEREAS, it is in the best interest of the City of Fort Calhoun, Nebraska, to the plat of said area of subdivision; and

WHEREAS, all things precedent to approval of said plat having been done;

NOW THEREFORE, BE IT ORDAINED BY THE MAYOR AND CITY COUNCIL of the City of Fort Calhoun, Nebraska, that the final plat of Welchert Acres, a subdivision in Washington County, Nebraska, as set forth in the attached plat map, hereto, is incorporated herein as though fully set forth herein, shall be and hereby is approved.

BE IT FURTHER ORDAINED THAT the Mayor and the City Clerk of the City of Fort Calhoun, Nebraska, shall be and hereby are authorized to affix their signatures to said final plat of Welchert Acres to indicate acceptance by the City of Fort Calhoun, Nebraska.

BE IT FURTHER ORDAINED THAT the minutes of the meeting of the City of Fort Calhoun, Nebraska, may reflect the passage of this Ordinance by repeating the caption thereto.

BE IT FURTHER ORDAINED THAT this Ordinance shall be in full force and effect from and after passage as provided by law.

Passed and approved this 20th of January, 2021.

	CITY OF FORT CALHOUN, NEBRASKA
ATTEST:	Mitch Robinson, Mayor
Alicia Koziol, City Clerk	



TRIPLE CROWN BASEBALL

FACILITY USE AGREEMENT

THIS AGREEMENT BETWEEN TRIPLE CROWN BASEBALL, FT. COLLINS, CO. AND THE CITY OF FT CALHOUN IS ENTERED INTO ON THIS 15th DAY OF JANUARY, 2021 FOR THE PURPOSE OF PROVIDING A QUALITY BASEBALL TOURNAMENT IN FT CALHOUN, NE FOR A ONE-YEAR PERIOD. FUTURE FIELD USAGE DATES (SUBJECT TO CHANGE IF THE CWS ADJUSTS DATES) WOULD BE:

JUNE 17-30, 2021

THIS AGREEMENT IS HEREBY EFFECTIVE FOR A TERM COMMENCING ON THE DATE SIGNED AND WILL EXPIRE ONCE THE FOLLOWING STIPULATIONS HAVE BEEN SATISFIED BY BOTH PARTIES.

TERMS OF AGREEMENT

A. THE CITY OF FT CALHOUN AGREES TO:

- 1. PROVIDE TRIPLE CROWN BASEBALL THE EXCLUSIVE USE OF THE FT CALHOUN LEGION BALLFIELD FROM 8AM-4PM ON THE DATES LISTED ABOVE.
- 2. THE TOURNAMENT DATES LISTED ABOVE ARE FIRM AND NOT TO BE CHANGED BY EITHER PARTY WITHOUT WRITTEN CONSENT BY BOTH PARTIES.
- 3. NOT ALLOW ANY OTHER BASEBALL TOURNAMENT TO BE HELD AT THESE FACILITIES ON THE DATES OF THE TRIPLE CROWN TOURNAMENT.
- 4. DRAG AND LINE FIELDS IN PREPARATION FOR THE FIRST GAMES ON EACH DAY OF THE TOURNAMENT AND AFTER EACH GAME PLAYED.
- 5. PROVIDE THE TRIPLE CROWN TOURNAMENT DIRECTOR WITH A KEY TO STORE-ROOM WHERE BASES, ETC. ARE KEPT **OR** HAVE SOMEONE AT THE SITE WITH THIS KEY IN CASE OF EMERGENCY.
- 6. ALLOW GAMES TO START AS EARLY AS 8:00 AM EACH DAY OF THE RENTAL AND TO CONTINUE AS LATE AS REQUIRED TO FINISH THE TOURNAMENT.

 EXCEPTIONS: TRIPLE CROWN MAY NOT SCHEDULE ANY GAMES STARTING LATER THAN 1:30PM. TRIPLE CROWN MAY NOT SCHEDULE MORE THAN THREE GAMES PER DAY.

- 7. PROVIDE TABLES AND CHAIRS FOR USE BY TRIPLE CROWN AS A BASE FOR OPERATIONS AND SALE OF NOVELTIES.
- 8. ALLOW TRIPLE CROWN TO DISPLAY BANNERS IN A PROFESSIONAL MANNER AT THE FACILITIES.
- 9. LIST THE TRIPLE CROWN TOURNAMENT IN ALL PUBLICITY AND PROMOTION DONE BY THE CITY OF FT CALHOUN.
- 10. ASSIST TRIPLE CROWN IN SECURING TEAMS FOR TOURNAMENT THROUGH NEWS RELEASES AND ANY OTHER TYPES OF PROMOTION THAT THE FACILITY CAN PROVIDE (WORD OF MOUTH).
- 11. PROVIDE THE NAMES AND PHONE NUMBERS OF LOCAL UMPIRE ASSOCIATION CONTACTS USED BY THE FACILITY.
- 12. IF FACILITY WOULD LIKE THEY CAN OPERATE CONCESSION STAND AND RETAIN ALL PROFITS.
- 13. NO GATE FEE WILL BE CHARGED TO ENTER THE FACILITY.
- 16. TRIPLE CROWN TOURNAMENTS MAY BE PLAYED IN ADVERSE WEATHER OR MUDDY CONDITIONS (EXCLUDING LIGHTNING). HOWEVER, THE **FINAL** DECISION ON THE PLAYABILITY OF THE FIELDS WILL BE LEFT TO THE **FACILITY SUPERVISOR.**
- B. TRIPLE CROWN BASEBALL AGREES TO:
 - 1. PROVIDE A TOURNAMENT DIRECTOR FOR THE TOURNAMENT.
 - 2. DO ALL BRACKETING FOR THE TOURNAMENT AND HANDLE DISTRIBUTION OF BRACKETS AT THE TOURNAMENT.
 - 3. BRACKETS WILL BE EMAILED TO BRUCE SILL OR CITY OF FT. CALHOUN NO LATER THAN JUNE 1.
 - 4. PAY FOR ALL UMPIRES USED DURING THE TOURNAMENT. A CHECK WILL BE BROUGHT TO THE TOURNAMENT BY THE TOURNAMENT DIRECTOR FOR ALL GAMES.
 - 5. SUPPLY ALL AWARDS.
 - 6. PUBLISH THE TRIPLE CROWN PRE-TOURNAMENT REGISTRATION FORM AND DISTRIBUTE WITHIN THE DRAWING AREA FOR THE TOURNAMENT.
 - 7. FURNISH COPY OF LIABILITY INSURANCE. (CERTIFICATE REQUEST FORM MUST BE COMPLETED IF ADDITIONAL INSURED ARE TO BE LISTED FOR THIS EVENT)

- 8. MAINTAIN BI-MONTHLY TO WEEKLY CONTACT TO REPORT ON PROGRESS OF TEAM ENTRIES AND TO FINALIZE ALL DETAILS.
- 9. USE TELEMARKETING, NEWSPAPERS, RADIO, TV, AND DIRECT MAILINGS TO ACTIVELY PROMOTE THIS TOURNAMENT.
- C. TRIPLE CROWN SPORTS AGREES TO PAY \$100 PER GAME PLAYED AT FT CALHOUN.

(Facility Director Print Name)	(Date)
(Signature)	-
(Address)	-
(City, State, Zip)	-
(Work Phone)	-
(Cell Phone)	
(Email Address)	
Brandon Hardy	
(Triple Crown Representative Print Name)	(Date)
(Signature)	-

TRIPLE CROWN SPORTS
3930 AUTOMATION WAY
FORT COLLINS, CO 80525
970-672-0568 DIRECT 970-223-3636 FAX 970-980-9588 CELL
BRANDON@TRIPLECROWNSPORTS.COM



Project	Project #	Stage	Funding Source	Recent Activity	Activity Needed	City Action Needed	Upcoming Deadline
				Met with Mayor and Schuler to review			
				options. Temp fix planned for this			
				summer and to budget a long term fix			
Clay Street Drainage	Conceptual	Conceptual	GO Fund	in the 2021-22 year.	Budget project for 2021-22.	Select budget year.	None
				Investigation was tabled until after		Approval of JEO agreement	
Sanitary Sewer Investigation	131216.13	Conceptual	Sewer Fund	manhole repairs completed.	None	when/if desired.	None
	131216.00						
	(General		Paving District / Street Fund	City has inquired about a title search,		Property acquistion of ROW	
Monroe Street Paving District	Engineering)	Conceptual	for City portion of work	awaiting results.	Conduct title search and acquire property	steps.	None
2018 Sanitary Sewer Rehabiliation	131216.18	Post Construction	Sewer Fund	Project is complete.	Monitor warranty period.	None	None
				Final plans have been delivered.			
2020 7th and Monroe Intersection				There is still no bid date from the			
Improvements	131216.19	Design	GO Fund	state.	Obtain expected bid date from the state.	None at this time.	None at this time.
				NGPC indicated Fort Calhoun was not			
				awarded a grant. Due to limited			
				funding, only one grant was	Re-apply for a grant in future budget		
Trail Feasibility Study	131216.20	Funding	GO Fund	distributed.	year.	None	None
Bett's Circle Drainage	131216.22	Post Construction	GO Fund	Project is complete.	Monitor warranty period.	None	None at this time.
- J	131216.00			,	, , , , , , , , , , , , , , , , , , ,		
	(General						
2018 Street Maintenance	Engineering)	Post Construction	GO Fund	Project is complete.	Monitor warranty period.	None	None at this time.
	131216.00			· ·	<i>-</i>		
	(General			Notified contractor of warranty issue	Contractor needs to correct deficiencies		
2018 Maintenance Building Demolition	Engineering)	Post Construction	GO Fund / Sales Tax	with seeding.	in seeding/final grading.	None	None at this time.
	0 0,		, , , , , , , , , , , , , , , , , , , ,	Grant being considered was not	Await further grant opportunities or		
GIS Utility Mapping	131216.24	Conceptual	Water/Sewer Fund	applicable to GIS mapping.	budget for project.	None	Unknown at this time
	131216.00	·	· ·	JEO provided approval of meter pit	Await final install and reimburse Owner	City, per agreement, will be	
Water Extension to Campground (meter	(General			and backflow pit as well as costing	of RV campground for city's share of the	responsible for meter pit	
pit and backflow pit)	Engineering)	Construction	Water/Sewer Fund	provided.	project.	cost.	Unknown at this time
F	131216.00				, ,		
	(General						
Adams Street Watermain Extension	Engineering)	Post Construction	Water/Sewer Fund	Project is complete.	Monitor warranty period.	None	None at this time.
2020 Asphalt Overlays	131216.26	Post Construction	GO Fund / Bonding	Project is complete.	Monitor warranty period.	None	None
			,	Work on Group B has begun.	7,1		
				Equipment is within the possession of			March 2021 completion for Group
Adams Street Corridor Phase 2 and 3	131216.27	Construction	Sales Tax / Private	the contractor.	Continue with construction.	None	В.
	101210.27			NEMA notified the city of a delay			
2020 Lift Station Flood Protection				within FEMA on reviewing		Consider approval of JEO Task	
Improvements	131216.28	Grant Funding	HMGP / Sewer Fund	applications. Still no award date.	Await NEMA/FEMA decision.	Order.	None at this time.
	131216.00		, octror rana				
Headwall Replacement at 14th and	(General			Project was awarded. Contracting is			Construction to begin in Spring
Court	Engineering)	Construction	GO Fund	underway.	Begin Construction.	None	2021.
		2230.000011					
Curb and Gutter along 12th Street by					Attorney needs to prepare a cost-share	Approve cost-share	
Elementary School	131216	Design	GO Fund	School is out to bid for the project.	agreement with city.	agreement when presented.	None at this time
Elementally School	131210	Design	GO T UTIU	school is out to bid for the project.	agreement with tity.	abiccinent when presented.	INOTIC OF UITS UITIC.